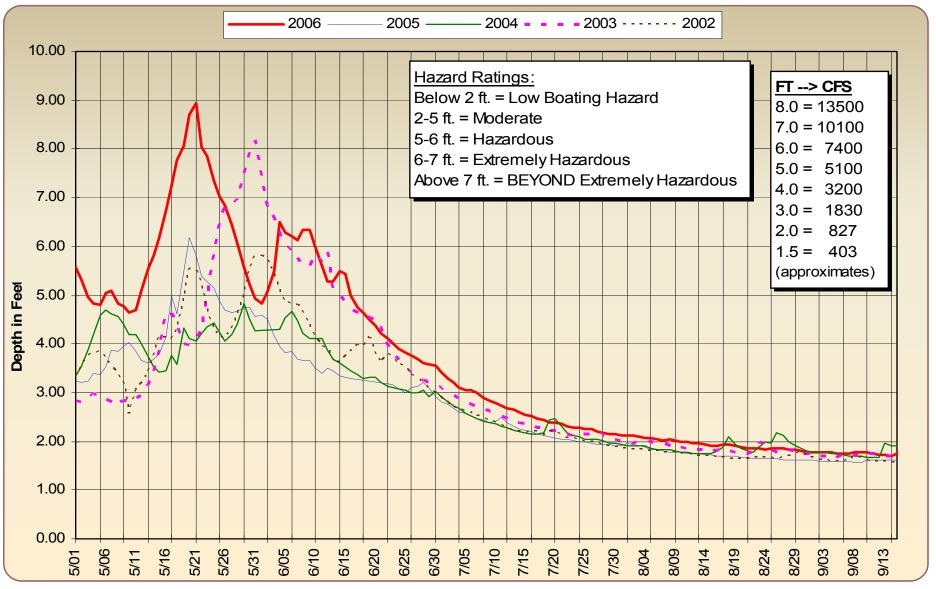
## Middle Fork of the Salmon River Hydrograph

Salmon-Challis National Forest

### Readings are taken near Middle Fork Lodge



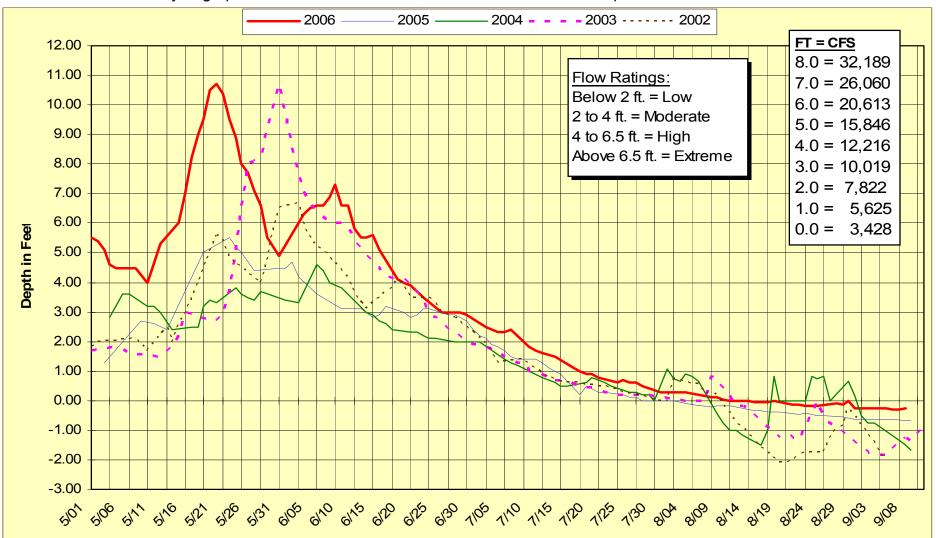
Note: This hydrograph is a very general guide for predicting flows. The lines merely connect daily flow readings. Considerable fluctuation can occur daily, especially on very warm days and after high-intensity rain storms.

## **Corn Creek Launch Site Hydrograph**

#### **MAIN SALMON RIVER**

Salmon-Challis National Forest

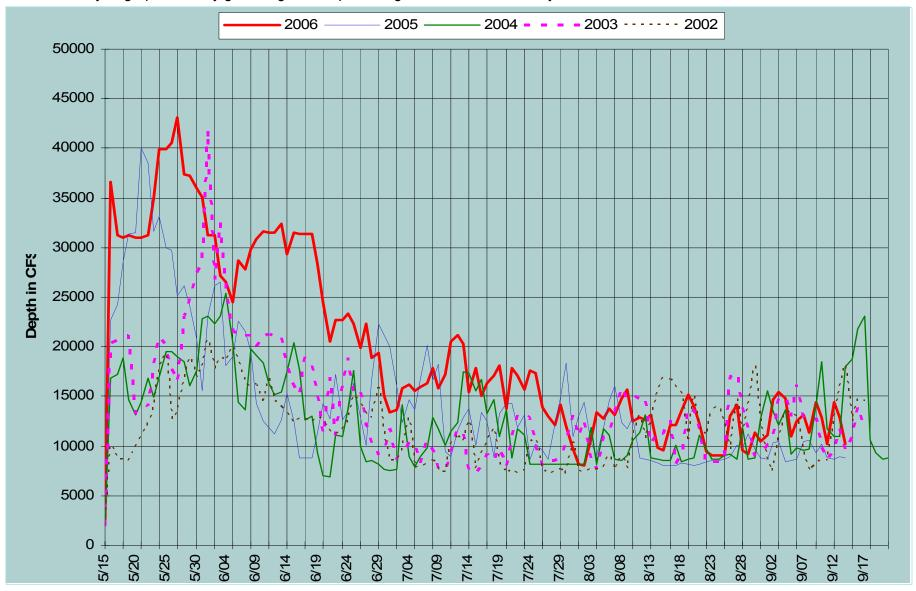
This hydrograph is for Corn Creek ONLY; more fluctuation can be expected further downstream.



Note: This hydrograph is a very general guide for predicting flows. The lines merely connect depth points which were read on the dates shown. Considerable fluctuation can occur daily, especially on very warm days and after high-intensity rain storms.

# Hells Canyon Creek Launch Site Hydrograph SNAKE RIVER

Note: This hydrograph is a very general guide for predicting flows. The lines merely connect CFS flows which were read on dates shown.



Because of releases from Hells Canyon Dam, considerable fluctuation can occur.

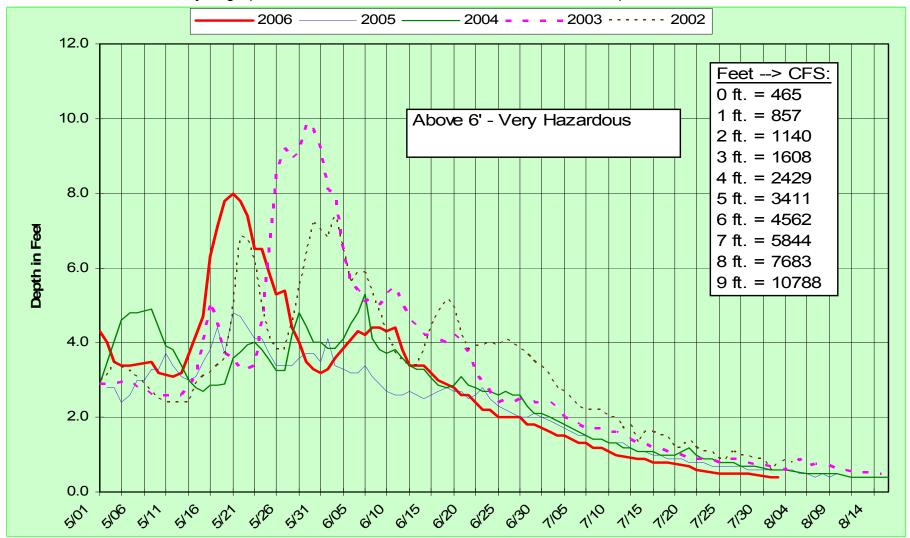
## **Paradise Launch Site Hydrograph**

#### **SELWAY RIVER**

**Bitterroot National Forest** 

Safe operation varies with the amount of experience of the operator, condition of the equipment, and difficulty of various rapids under various flow conditions.

This hydrograph is for Paradise ONLY; more fluctuation can be expected downstream.



Note: This hydrograph is a very general guide for predicting flows. The lines merely connect points which were read on the dates shown. Considerable fluctuation can occur daily, especially on very warm days and after high-intensity rain storms.